ELABORATION OF MAPS FOR CLIMATIC AND SEISMIC ACTIONS FOR STRUCTURAL DESIGN IN THE BALKAN REGION

27-28 October 2015, Zagreb



WELCOME to the Workshop "Elaboration of maps for climatic and seismic actions for structural design in the Balkan region"



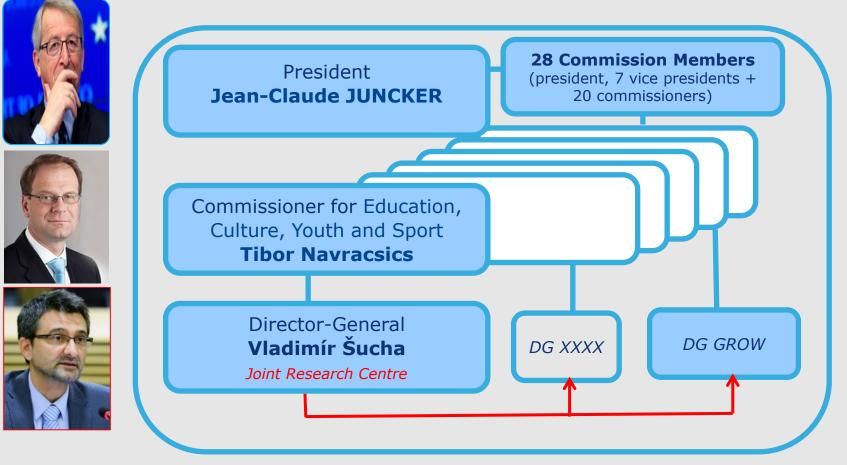
Artur Pinto

Head of Unit
European Laboratory for
Structural Assessment
Institute for the Protection and
Security of the Citizen

Joint Research Centre

Serving society
Stimulating innovation
Supporting legislation
www.jrc.ec.europa.eu

The JRC inside the European Commission





Support to the adoption and implementation of the Eurocodes

Who?

- European Commission (DG GROW and DG JRC)
- •In cooperation with: CEN, Member States, and National Standardization Bodies (NSBs)

How?

- •Informatics tools (Eurocodes website, helpdesk, NDPs database, publications database, ...)
- •Training Workshops (Level 1, Level 2/3)





International Promotion and Training on the Eurocodes

2005 – Start of the JRC – Eurocodes promotion with pilot events

2009 -2011 'BSI project'

Promotion in 3rd countries

2014
Coordinated
promotion of
European
standards
and policies


















2012 -2014 Eurocodes Promotion on the Basis of Political Drivers (e.g. EU-Russia dialogues, and E&I - Balkan Region)











- to strengthen the capacities of the stakeholders from non-EU countries in the Balkan region for elaboration of maps for climatic and seismic actions for structural design with the Eurocodes
- to facilitate regional cooperation and networking among non-EU countries in the Balkan region towards successful implementation of the Eurocodes



ELABORATION OF MAPS FOR CLIMATIC AND SEISMIC ACTIONS FOR STRUCTURAL DESIGN IN THE BALKAN REGION

27 - 28 October 2015 Zagreb, Croatia

Organised by

EUROPEAN COMMISSION - DG Joint Research Centre

Supported by

EUROPEAN COMMISSION

JRC Enlargement and Integration Action

CEN/TC250

UNIVERSITY OF ZAGREB, Croatia

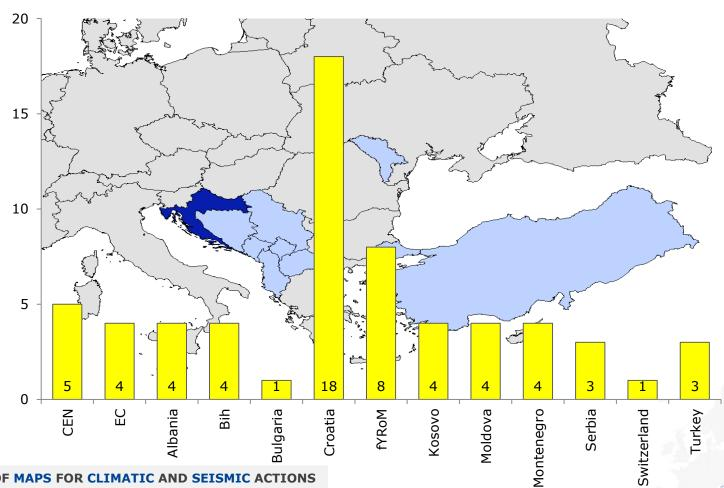






Participation

47 participants + 10 lecturers + 6 organisers = 63



ELABORATION OF MAPS FOR CLIMATIC AND SEISMIC ACTIONS FOR STRUCTURAL DESIGN IN THE BALKAN REGION



Have a fruitful workshop!

http://eurocodes.jrc.ec.europa.eu

